





MAJOR LANDFORMS OF THE EARTH

You must have seen some of the landform features as shown in the Figure 6.1 below. You will notice that the surface of the earth is not the same everywhere. The earth has an infinite variety of landforms. Some parts of the lithosphere may be rugged and some flat.

These landforms are a result of two processes. You will be amazed to know that the ground you are standing on is slowly moving. Within the earth, a continuous movement is taking place. The first, or the **internal process** leads to the upliftment and sinking of the earth's surface at several places.



Do you know?

A hill is a land surface that rises higher than

the surrounding area. Generally, a steep hill with an elevation of more than 600 metres is termed as a mountain. Name some mountains with a height of more than 8,000 metres.

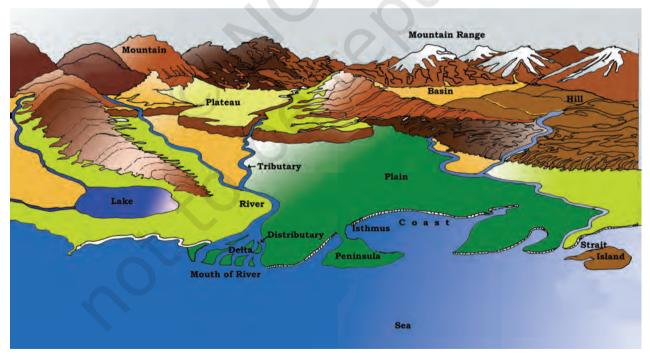


Figure 6.1: Landforms



Let's Do

Making of a Mountain:

- 1. All you require is a pile of paper.
- 2. Put the papers on your table.
- 3. Push the papers from both sides by your hands.
- 4. The sheet will be folded and rise into a peak.
- 5. You have made a mountain!
 In the same process our Himalayas and the Alps were formed!

The second, or the **external process** is the continuous wearing down and rebuilding of the land surface. The wearing away of the earth's surface is called **erosion**. The surface is being lowered by the process of erosion and rebuilt by the process of **deposition**. These two processes are carried out by running water, ice and wind. Broadly, we can group different landforms depending on elevation and slope as **mountains**, **plateaus and plains**.

MOUNTAINS

A **mountain** is any natural elevation of the earth surface. The mountains may have a small summit and a broad base. It is considerably higher than the surrounding area. Some mountains are even higher than the clouds. As you go higher, the climate becomes colder.

In some mountains, there are permanently frozen rivers of ice. They are called **glaciers**. There are some mountains you cannot see as they are under the sea. Because of harsh climate, less people live in the mountain areas. Since the slopes are steep, less land is available for farming.





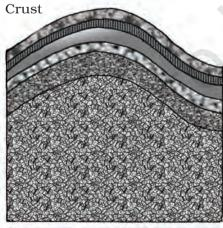


Figure 6.2 : Fold Mountains (Himalayas)

40

THE EARTH: OUR HABITAT

Mountains may be arranged in a line known as **range**. Many mountain systems consist of a series of parallel ranges extending over hundreds of kilometres. The Himalayas, the Alps and the Andes are mountain ranges of Asia, Europe and South America, respectively (Figure 5.1). Mountains vary in their heights and shape.

There are three types of mountains- Fold Mountains, Block Mountains and the Volcanic Mountains. The Himalayan Mountains and the Alps are young fold mountains with rugged relief and high conical peaks. The Aravali range in India is one of the oldest fold mountain systems in the world. The range has considerably worn down due to the processes of erosion. The Appalachians in North America and the Ural mountains in Russia (Figure 5.1) have rounded features and low elevation. They are very old fold mountains.

Block Mountains are created when large areas are broken and displaced vertically. The uplifted blocks are termed as horsts and the lowered blocks are called graben. The Rhine valley and the Vosges mountain in Europe are examples of such mountain systems. Locate them on the world map in the atlas and find out some more examples of this type of landforms.

Volcanic mountains are formed due to **volcanic**

activity. Mt.Kilimanjaro in Africa and Mt.Fujiyama in Japan are examples of such mountains.

Mountains are very useful. The mountains are a **storehouse** of water. Many rivers have their source in the **glaciers** in the mountains. Reservoirs are made and the water is harnessed for the use of people. Water from the mountains is also used for irrigation and generation of hydro-electricity. The **river valleys** and **terraces** are ideal for cultivation of crops. Mountains have a rich variety of **flora** and **fauna**. The forests provide fuel, fodder, shelter and other products like



Do you know?

Mauna Kea (Hawaii) in the Pacific Ocean is

an undersea mountain. It is higher than Mount Everest being 10,205 metres high.

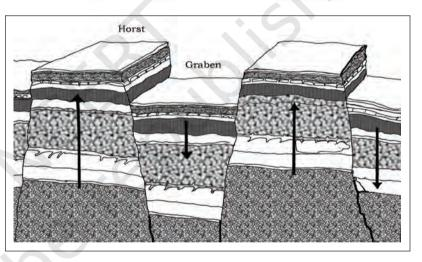


Figure 6.3: A Block Mountain




Figure 6.4: A Volcanic Mountain



Can you name this sport?



Figure 6.5 : Plateau

gum, raisins, etc. Mountains provide an idyllic site for tourists. They visit the mountains for their scenic beauty. Several sports like paragliding, hang gliding, river rafting and skiing are popular in the mountains. Can you name some places in the Himalayas associated with these sports?

PLATEAUS

A plateau is an elevated flat land. It is a flat-topped **table land** standing above the surrounding area. A plateau may have one or more sides with steep slopes. The height of plateaus often varies from few hundred metres to several thousand metres. Plateaus, like mountains may be young or old. The Deccan plateau in India is one of the oldest plateaus. The East African Plateau in Kenya, Tanzania and Uganda and the Western plateau of Australia are other

examples. The Tibet plateau (Figure 5.1, p.31) is the highest plateau in the world with a height of 4,000 to 6,000 metres above the mean sea level.

Plateaus are very useful because they are rich in mineral deposits. As a result, many of the mining areas in the world are located in the plateau areas. The African plateau is famous for gold and diamond mining. In India huge reserves of iron, coal and manganese are found in the Chhotanagpur plateau.

In the plateau areas, there may be several waterfalls as the river falls from a great height. In India, the Hundru falls in the Chhotanagpur plateau on the river Subarnarekha and the Jog falls in Karnataka are examples of such waterfalls. The lava plateaus are rich in black soil that are fertile and good for cultivation. Many plateaus have scenic spots and are of great attraction to tourists.

PLAINS

Plains are large stretches of flat land. They are, generally, not more than 200 metres above mean sea level. Some plains are extremely level. Others may be slightly rolling and undulating. Most of the plains are formed by rivers and their tributaries. The rivers flow down the slopes of mountains and erode them. They carry forward the eroded material. Then they deposit their load consisting of stones, sand and silt along their courses and in their valleys. It is from these deposits that plains are formed.

Generally, plains are very fertile. Construction of transport network is easy. Thus, these plains are very thickly-populated regions of the world. Some of the largest plains made by the rivers are found in Asia and North America. For example, in Asia, these plains are formed by the Ganga and the Brahmaputra in India and the Yangtze in China.

Plains are the most useful areas for human habitation. There is great concentration of people as more flat land is available for building houses, as well as for cultivation. Because of fertile soils, the land is highly productive for cultivation. In India too, the Indo-Gangetic plains are the most densely populated regions of the country.



Figure 6.6: Plains



Figure 6.7 : Rope Bridge (Arunachal Pradesh)

Do you know?

Swachh Bharat Mission: Healthy mind lives in healthy body and for a healthy body clean environment particularly clean water, air and hygienic surroundings are pre-requisites. Swachh Bharat Mission, a government of India Programme aims to achieve all these for people.

LANDFORMS AND THE PEOPLE

Humans have been living on different kinds of landforms in different ways. Life is difficult in mountainous areas. Plains provide much better conditions. It is easy to grow crops, build a house or a road in a plain than a mountain. Can you point out some differences in the ways people live on different kinds of landforms? Sometimes.






Figure 6.8 : A polluted river

natural calamities such as earthquakes, volcanic eruption, storms and floods cause widespread destruction. Huge loss of life and property takes place. By creative awareness about such incidences we may lower the risks.

You may find out from your own surroundings in how many ways we use the land and water. Quite often we use the land in a wasteful manner, for example constructing houses on a fertile land. Similarly we throw garbage on land or in water making them dirty. We should avoid using such important gifts of nature in a careless manner. The available land is not only for our use. It is our duty to leave the earth a better place for future generations as well.





EXERCISES

1.	Ans	swer the following quest						
(a) What are the major landforms?								
	(b)	(b) What is the difference between a mountain and a plateau?						
	(c)) What are the different types of mountains?						
	(d)							
(e) How are plains formed?			deforms? Detween a mountain and a plateau? Express of mountains? Deful to man? Deful to man? Desire thickly populated? Thickly populated? The populated? The populated? The plains (iii) aspect The plains (iii) the plateaus The plains (iii) India The plains (iii) India The plains (iii) China The range of Europe is The plains (iii) the Rockies The pla					
	(f)	Why are the river plains thickly populated?						
	(g)	Why are mountains thinly populated?						
2.	Tic	Tick the correct answers.						
	(a) The mountains differ from the hills in terms of			ns of				
		(i) elevation	(ii) slope	(iii) aspect				
	(b)	Glaciers are found in						
		(i) the mountains	(ii) the plains	(iii) the plateaus				
	(c)	(c) The Deccan Plateau is located in						
		(i) Kenya	(ii) Australia	(iii) India				
	(d)	The river Yangtze flows in						
		(i) South America	(ii) Australia	(iii) China				
	(e)	An important mountain range of Europe is						
		(i) the Andes	(ii) the Alps	(iii) the Rockies				
•	Fill	l in the blanks.						
1. A is an unbroken flat or a low-level land.			-level land.					
	2.	 The Himalayas and the Alps are examples oftype mountains. areas are rich in mineral deposits. 						
	3.							
	4. The is a line of mountains.			ins.				
	5. Theareas are most productive for farming.			5. Theareas are most productive for farming.				
T	HING	es To Do						

1. What kind of landforms are found in your state? Based on the reading of this chapter, say how they are of use to the people.

Map Skills

- 1. On an outline map of the world, mark the following:
 - (a) Mountain ranges: Himalayas, Rockies and Andes.
 - (b) Plateau: Tibet.

